

District of Columbia Geographic Information System Steering Committee December 11th, 2012

Matt Crossett GIS Manager (Interim) District of Columbia Office of the Chief Technology Officer matthew.crossett@dc.gov 202-442.7100







Agenda

- GISSC Business Quorum
- GIS News
 - ❖ OCTO GIS moved to 200 I (Eye) ST SE (Navy Yard Metro Green Line)
 - Continued progress on DC Atlas All-In-One upgrade to DC Atlas Plus
 - Fall 2012 Broadband Data Load and Broadband Map
 - 2013 Planimetrics and Ortho Project
 - SuperStorm Sandy Support
- ArcGIS 10.1 Progress Report Zhen Lo
- Data Report Chris Faust
- Training Report Eva Stern
- Agency Presentation DPW's David Koehler, Leaf Collection App







Introductions & Quorum







Minutes from last meeting



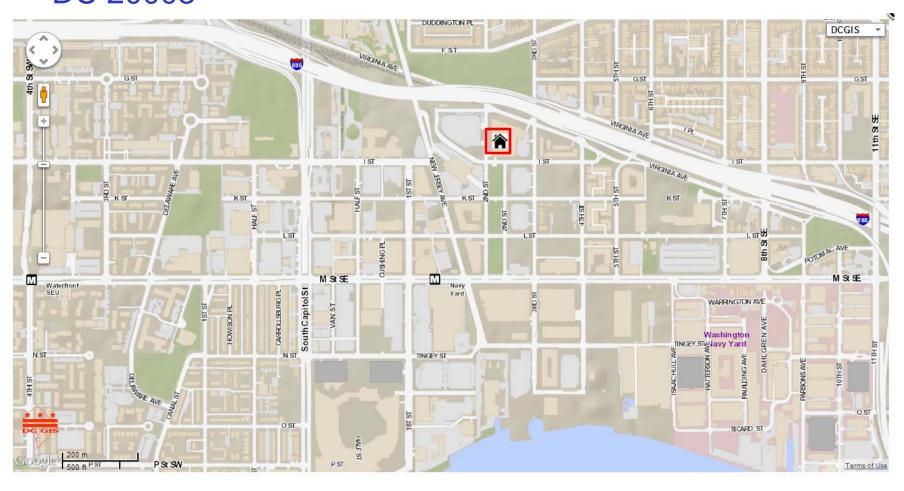




News: We've moved! OCtO



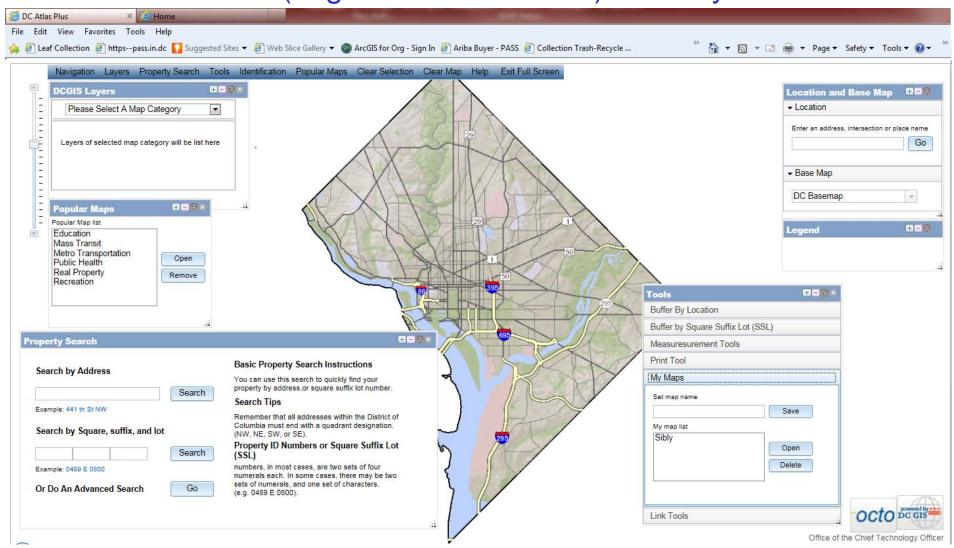
OCTO GIS now located at: 200 I (Eye) ST SE, Washington, DC 20003







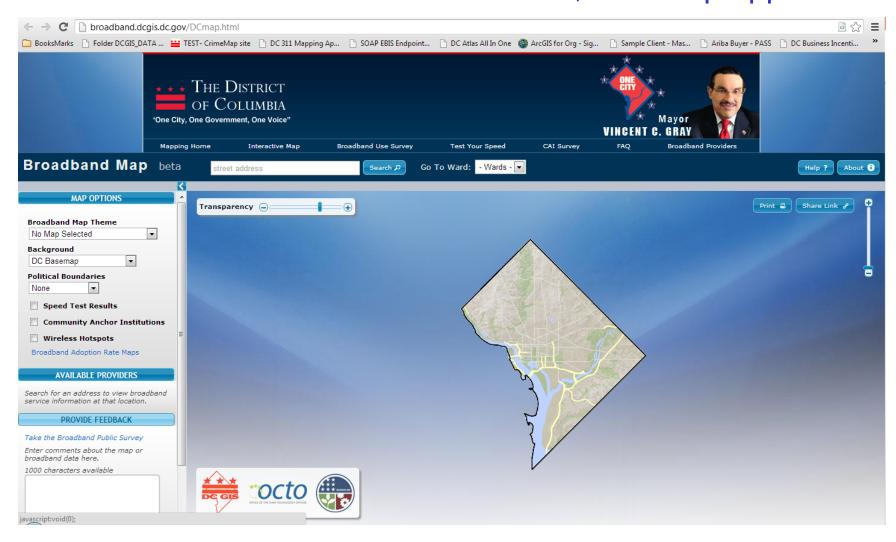
DC Atlas Plus (migration of DC Atlas) January







SBI Grant – submitted Fall 2012 data, new map app







- Continuing application migrations to support AGS 10.1
- Recent application enhancements- TOPS, GoDCGo, Circulator Map, Bulk Trash, Leaf Collection, MAR web service etc
- 2013 Planimetric & Ortho Project; Height Study
- Hurricane Sandy support & Inauguration
- Executed FY13 software procurements
 - ESRI ELA YR3, Google Maps and Earth, Citrix and business data
 - Plan to upgrade to Xtools 9 (currently running v6)





MAR Updates

- Completed review of 2012 Orthophoto for changes affecting the MAR. This process resulted in about a dozen new address, and dozens of updates to existing addresses. These updates were mainly addresses changing their status from active to retire or assigned to active.
- A MAR Geocoder 3.0 User Guide was published.
- Added new large residential and commercial developments to the MAR. Villages at Dakota Crossing Phase I and II. Market at Dakota Crossing, The Hampshires Phase I and Chancellors's Row Phase III.

VPM Updates

- Total Reservations available in DC GIS (1001)
 - Archived Reservations (86)
 - Production Reservations (915)



Migration Path to ArcGIS 10.1- Status Zhen Lo





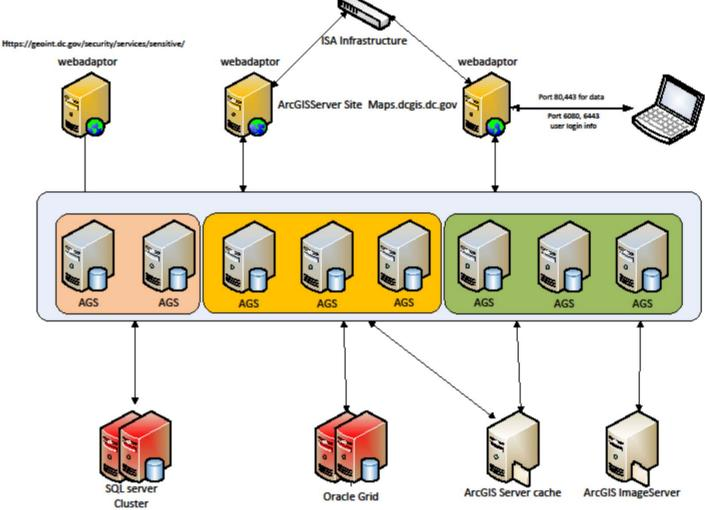


ArcGIS 10.1 Status

- Rebuild of DCGIS/OP Tools underway (presently in VB6 will be C#) 85% complete.
- Republished all map services as 10.1, also published several utilities for printing, manage cached maps etc.
- Support for special projects that require database versioning and web transaction editing are available via a new SQL Cluster
- ArcGIS Server Architecture redesigned to be more stable and scalable
- Oracle RAC Cluster will move to the Oracle Grid
- Migration 40+ applications to work with 10.1



ArcGIS Server 10.1 Architecture





We are not there yet....



- ArcGIS Server 10.1 Now available (running concurrent with 9.3.1)
 - But maps.dcgis.dc.gov url is dependent on app migration
- SQL Cluster 2010 Now
- DCGIS resource pool (test environment) Now
- DCGIS Central Oracle Grid 11g cluster February
 - Presently testing during December, automated feeds, data updates etc.
- Citrix 6.5 with ArcGIS Desktop 10.1- March



Data Report Chris Faust







Updated Datasets



- Anacostia Watershed Project
- Aerial Photography 2012
- Bicycle Lane
- Broadband Adoption 2010 Tract
- Broadband Adoption Ward
- Cama Residential, Condo, Commercial
- Charter School
- DC Circulator
- DC Agency
- Community Gardens
- Green Site
- Grocery Store
- Heritage Trail
- Leaf Boundary
- Metro Rush Plus

- Notary Public
- Owner Point
- Office of Aging Lead Agency Location
- Primary Care Center
- Public School
- Public School Closed
- Public School Garden
- Residential Parking Permits
- Sale Point
- Speed Camera
- Wireless Hot Spot
- Zip Car



Next Data Load



- Business Data
- Camera
- Embassy
- Leaf Boundary
- Street Centerline
- Street Segment
- Street Light
- Street Tree



Training Report Eva Stern







Training Report



- Summary of training for FY 2012
 - WDA GIS classes
 - Advanced Training
- What's coming in FY 2013
- ArcGIS Online Subcommittee



FY 2012



- Overview class 77 Students
- Google (Earth) DC 71 Students
- ArcGIS 28 Students
- Special classes (CFSA & DOES) 9 students
- Advanced Training 13 students



FY 2013



- 4 WDA Classes completed
- Upcoming WDA Classes:
 - Google Earth DC, December 12 and January
 - Overview, January
 - ArcGIS, January 23-25
- ArcGIS 10.1 training will be added later in FY13



ArcGIS Online Subcommittee OCTO



- 2 Meetings
- Members from OCTO, DDOT, OP, MPD, DPW, FEMS, OCFO, Private Sector
- Topics of Discussion
 - Data and map management
 - Administration roles
 - AGO on agency sites
 - Risk management
- Employee training late January



Agency Presentation David Koehler (DPW) Leaf Collection







Leaf Collection Tracking



- Paper Maps and Colored Pencils
- GIS Daily Entry of Collection Data into Street Centerline Attributes based on Maps
- Internet application for citizens to enter address and get information about the collection operations in their vicinity
- Field data entry




Seasonal Leaf Collection



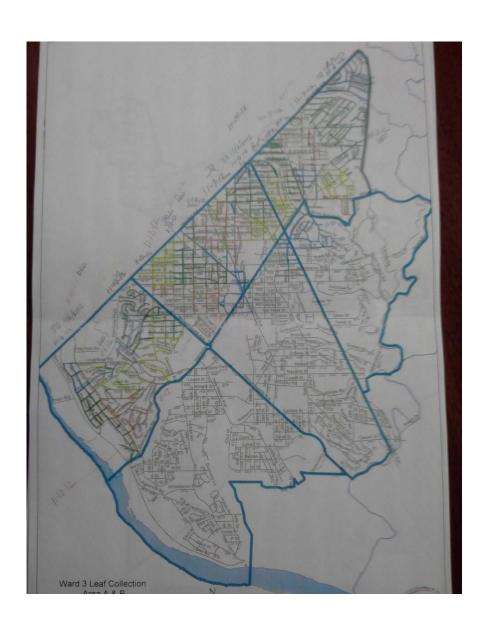


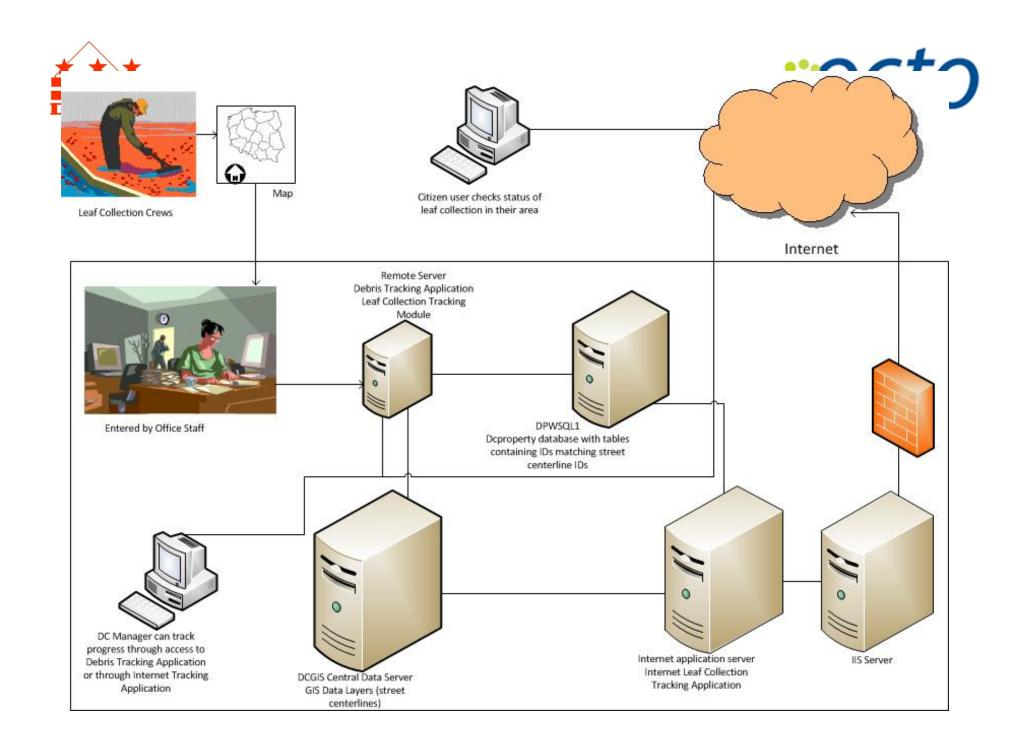
Leaf Season Brochure

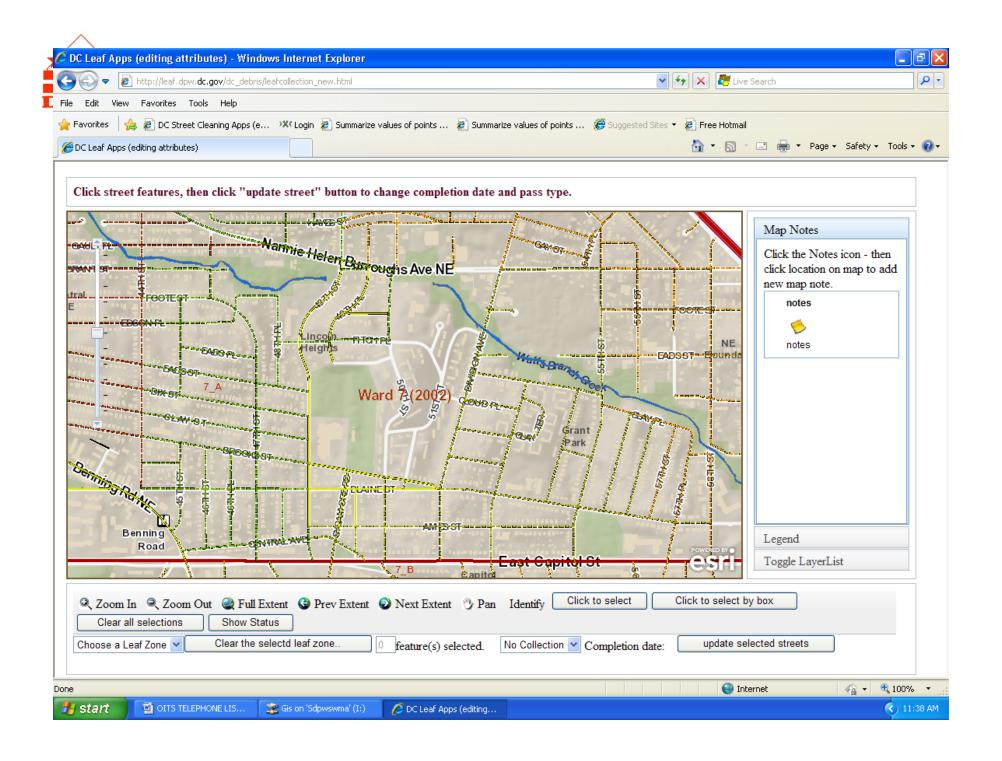


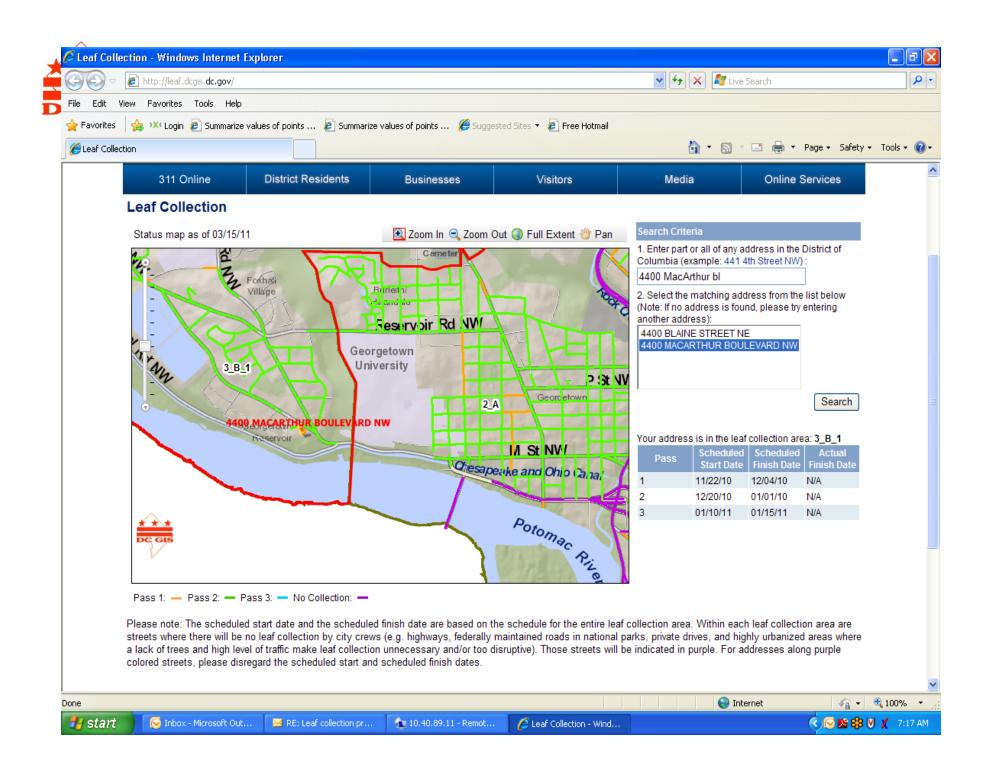


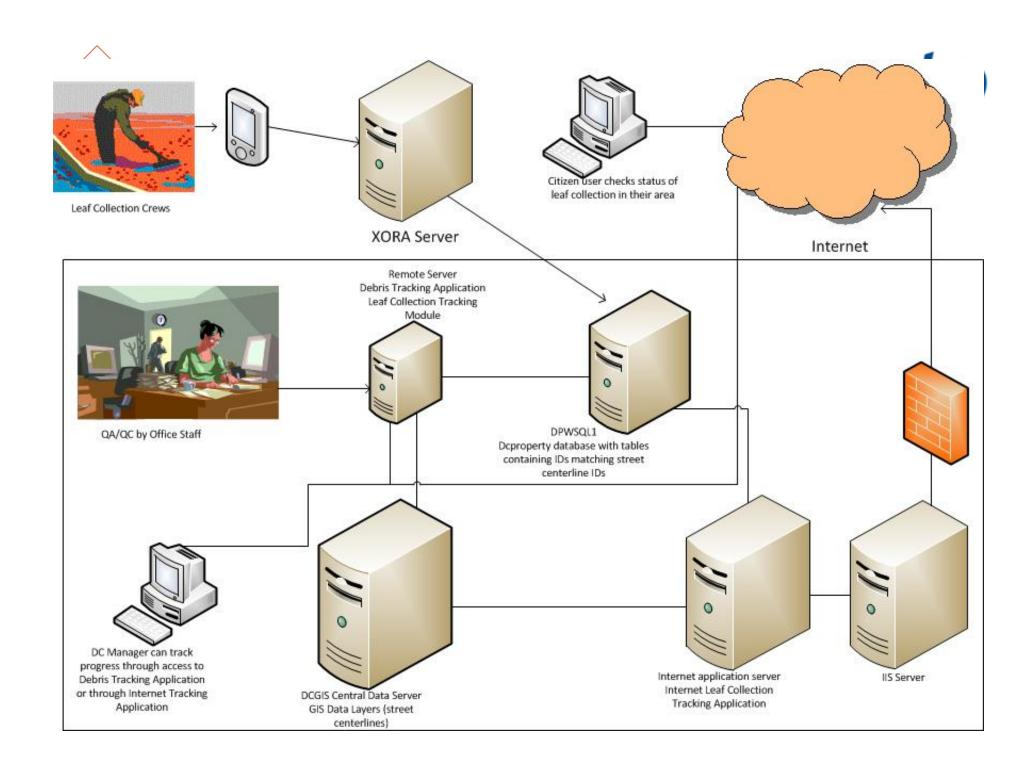
Tracking Progress













XORA is a cell phone application cocto development environment





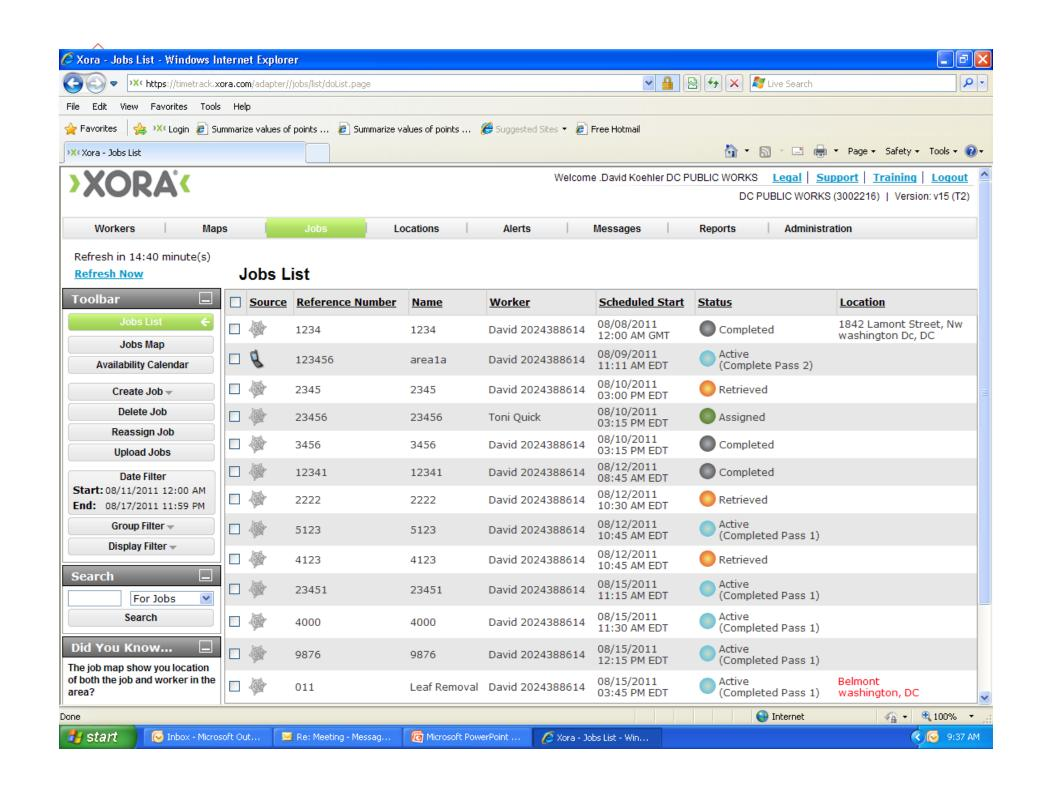


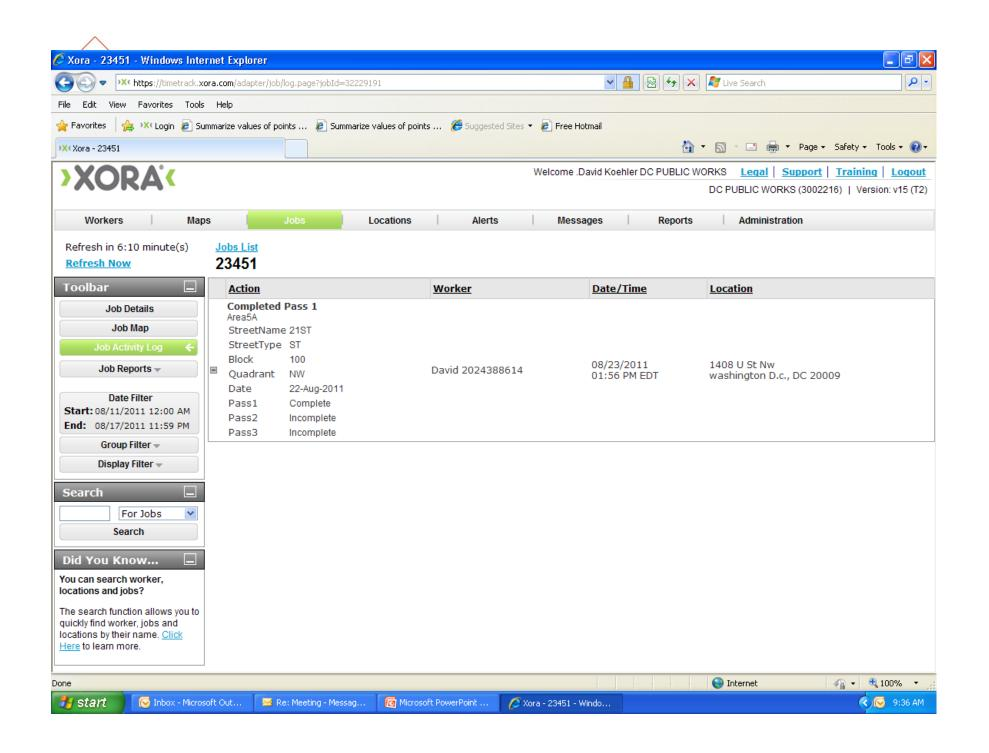
XORA Cell Phone Application



Data Collected:

- 100 Blocks
- Street Name
- Street Type
- Quadrant
- Date







Getting Data from XORA Server to DPW Server

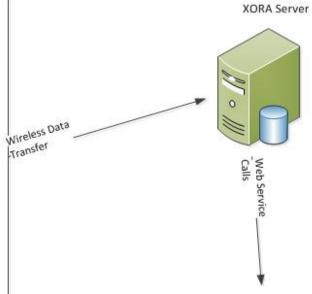


- XORA provides an API with XML WSDLs
- Scripts can be Written to Pull Data from XORA and Write to Feature Service in Dcproperty Database
- An Approval script is run to update the Map Service used by the Public Application



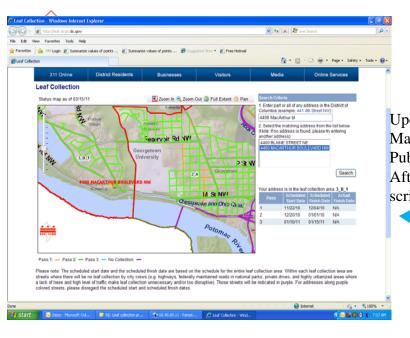


Cell Phone Data Entry - Job 1AP1 100 Block(s) Street name 1 Action Street type Quadrant Date of completion 4100, 4200, 4300, 4400 MacArthur Blvd NW 09/14/2011 4600 W St NW 09/14/2011 3700, 3800 Reservoir Rd NW 09/14/2011 3300, 3400, 3500 Prospect NW 09/14/2011



DCPROPERTY Nora_in Table Database on DPWSQL1

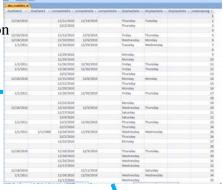
Block	Street name	Street Type	Quadrant	Completion Date	Block Address	Job ID
4100	MacArthur	Blvd	NW	09/14/2011	4100 MacArthur Blvd NW	1AP1
4200	MacArthur	Blvd	NW	09/14/2011	4200 MacArthur Blvd NW	1AP1
4300	MacArthur	Blvd	NW	09/14/2011	4300 MacArthur Blvd NW	1AP1
4400	MacArthur	Blvd	NW	09/14/2011	4400 MacArthur Blvd NW	1AP1
4600	W	St	NW	09/14/2011	4600 W St NW	1AP1
3700	Reservoir	Rd	NW	09/14/2011	3700 Reservoir Rd NW	1AP1
3800	Reservoir	Rd	NW	09/14/2011	3800 Reservoir Rd NW	1AP1
3300	Prospect	St	NW	09/14/2011	3300 Prospect St NW	1AP1
3400	Prospect	St	NW	09/14/2011	3400 Prospect St NW	1AP1
3500	Prospect	St	NW	09/14/2011	3500 Prospect St NW	1AP1



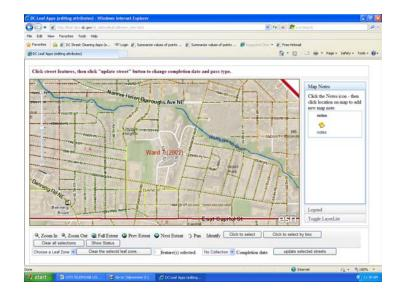


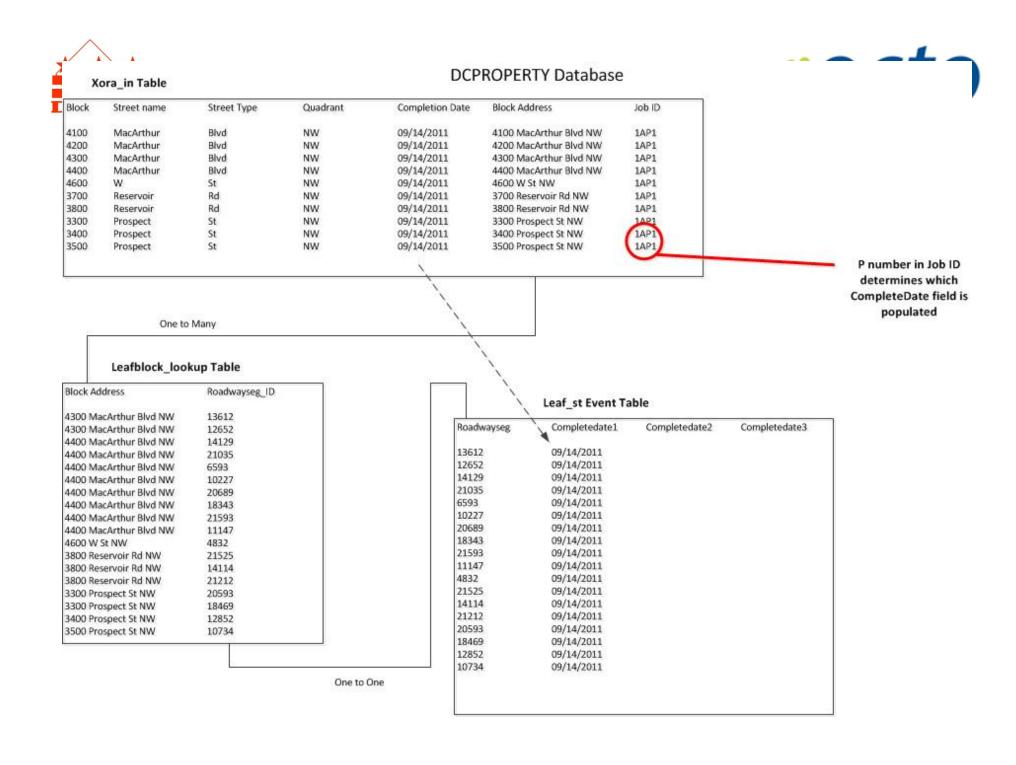
Feature Service

Updates
Map Service for
Public Application
After approval
script is run











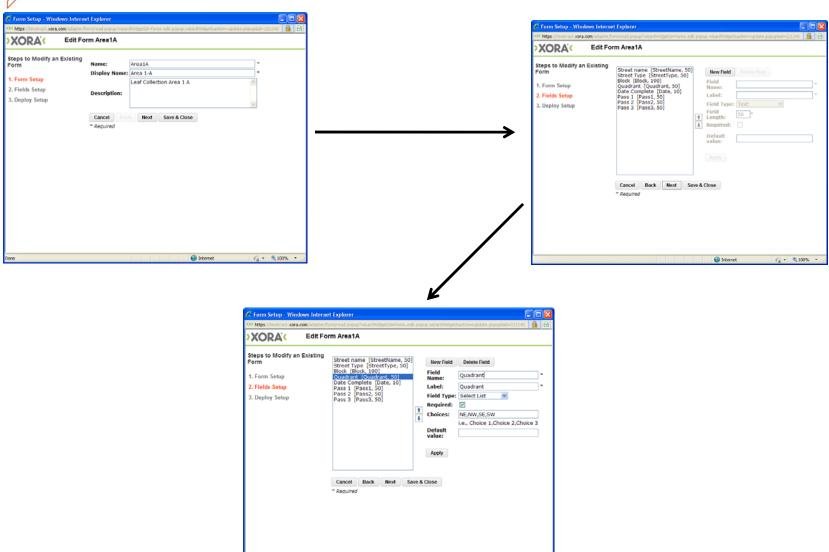
Leaf Collection Tracking SQLServer Database



- Used by Internal Leaf Collection Editing Application
- Used by Public Leaf Collection Internet Application
- Collection Status Matched to Street Segments Through Roadwayseg_ID
- Lookup Table Needed to Match Street Block Data
 Collected Through XORA to the Status Table used by the Applications



Creation of Forms and Drop Down Menus







DC GISSC Adjourned Thank you